

Tools: Application, Benefits and Linkages for Ecosystems (TABLES)

Professor Alister Scott BA PhD MRTPI

Workpackages 9 and 10 "Develop and Test tools to embed ecosystem thinking in daily policy and decision-making practices".



A 15-month mission

- Image removed due to copyright
- Imagine the star ship enterprise.

To boldly go...

Out of existing comfort zones

- Co-production
- Transdisciplinarity
- Improvisation
- Communicating clearly
- Breaking boundaries
- Making mistakes
- Thinking outside boxes

Seek out challenging research questions



 How to better connect ecosystem assessment (EA) and spatial planning (SP) frameworks, thinking and tools into the wide range of agendas that are now being developed across the built and natural environment so it maximises integration and joined-up policy and decision making.

Identify governance problems from real world users



AONBs

- Top down
- Well established designation
- Landscape scale
- Planning centric
- Statutory protection
- Formalised partnerships



NIAs

- Bottom up
- New designation
- Landscape scale
- Environment centric
- No statutory protection
- Partnerships emerging



Cross academic, policy, practice and scalar divides



Birmingham City University Scott, Carter, Curzon (Relu IV) spatial planning and environmental governance)

University of Cranfield

Harris, Corstanje (Urban BESS; environmental science, modelling and policy)

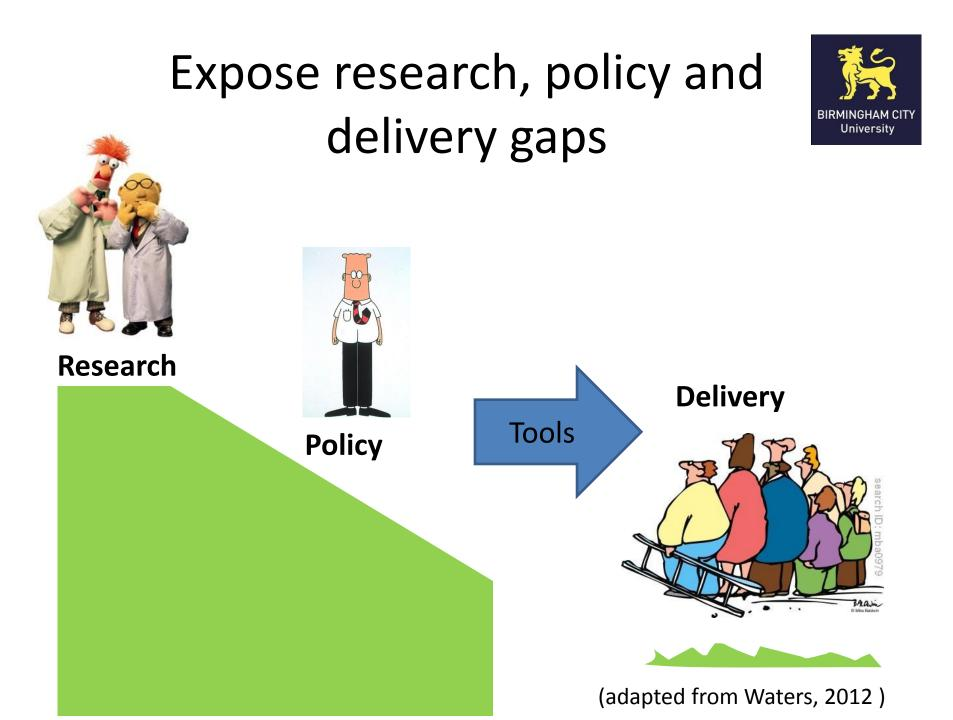
- National Farmers Union Collier (Chief Rural Affairs Adviser)
- David Jarvis Associates
 Gibbs (spatial planning and landscape)
- Cutting Edge Planning and Design
 Lainton (CEO Planning and Environment)
- Natural England

Waters, Grace, Sunderland (Ecosystem Approach, Sustainability and Land Use and Economic Valuation)

Localise West Midlands

Leach and Cobbing (localisation and development economics)

- Pundamilia Ltd Everard (CEO environmental science and policy)
- Rural Strategy Wakeford (CEO OECD chair rural areas)



Identify, review and test existing tools

- **Identify** tools that can embed ecosystem thinking within them
- Focus on tools that are currently used in policy and practice
- Develop tools' suitability for tackling identified problems in practice.
- Test tools in case studies and other work packages





Co-operate and work with policy practice and research experts

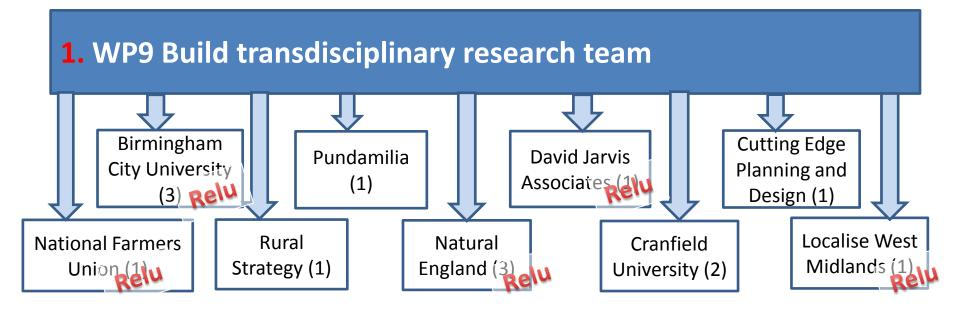


- TABLES Advisory Group
 - Collingwood Environmental Planning
 - Kevin Watts (Forest Research)
 - Bob Watts (EA)
 - Simon Smart (CEH)
 - Nick Grayson (Birmingham City Council)
 - RTPI

- NEA Groups
 - WP PIs 1-8
 - Expert Panel
 - Stakeholder Group

Methodology

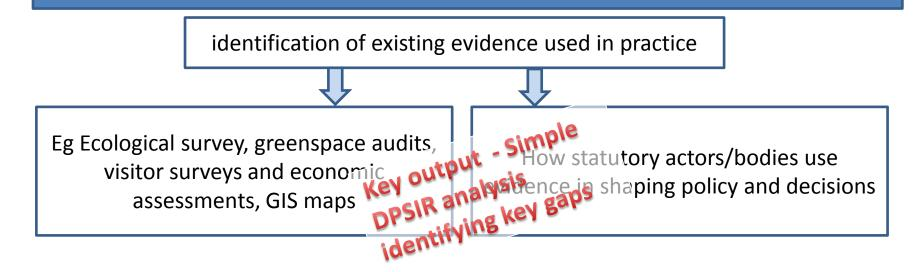
A brief tour of who, how, what and when!



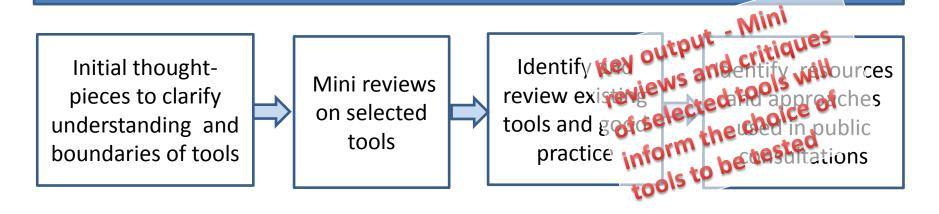
2. WP9 Work with spatial and governance frameworks within selected NIAs and AONBs



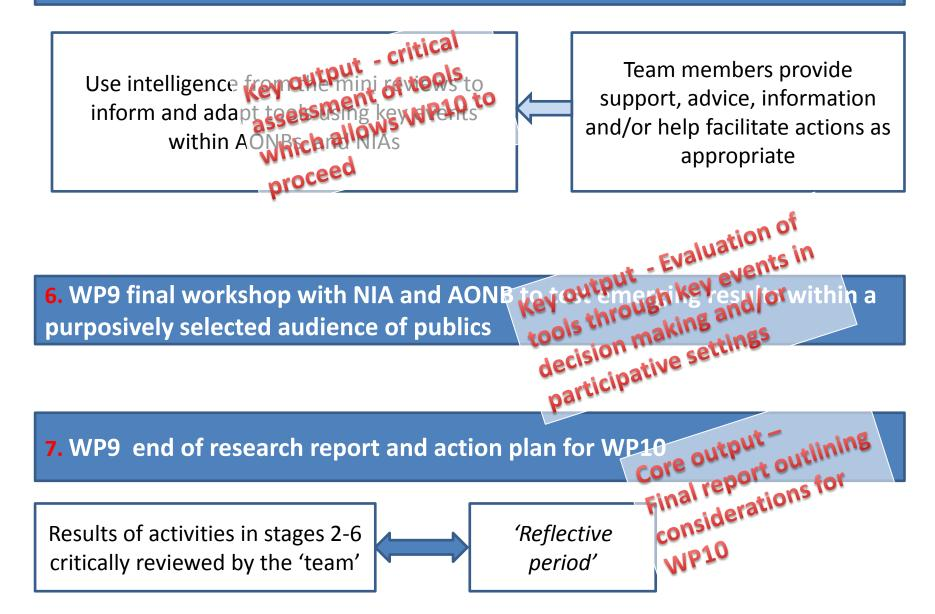
3. Review drivers and pressures for change within existing practice



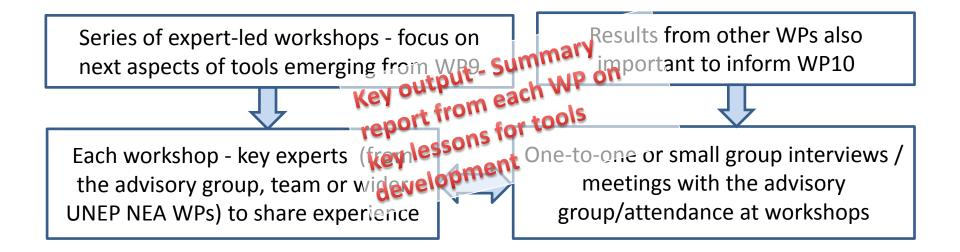
4. Identify and review appropriate assessment tools to address pre-defined management problems



5. WP9 Active use/assessment of tools within workshop and conference format



8. WP10 Tool critique and development workshops



9. WP10 Development and enhancement of tools

Team use results from WP9 to develop/adapt the tools for testing in real life settings within NIA/AONB and other WPs



10. Pilot testing of tools

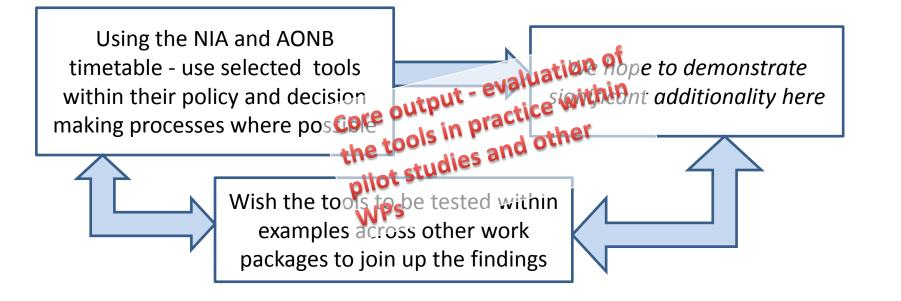




Chart showing 11 phases of methodology

Phase	WP9						TRANS		WP10								
	May 2012	Jun	Jul	Aug	Sep	Oct	Nov	Dec	Jan 2013	Feb	Mar	Apr	May	Jun	Jul	Aug	Sep
1																	
2																	
3																	
4																	
5																	
6																	
7																	
8																	
9																	
10																	
11																	

Progress: Team



Date	Activity
18 May 2012	Research team meeting
	 Initial definition/thought-pieces of tools Brief being prepared for full tools reviews Reviewing past reports and literatures Building of advisory group via telephone calls and meetings
	Other relevant meetings
	 RTPI VNN Bridge workshop BESS launch RELU/INTERREG Spatial Planning and Ecosystem services tools East Anglia (11th July) EKN Spatial planning workshop (12 July)

Progress: NIA



Date	Activity
8 May	Meetings with senior managers BBCWT
22 May	Attended launch of NIAs in London as member of BBC team
14 June	Meeting with Black Country Consortium
14 June	Meeting with Birmingham City Council
29 May-1 June	Facilitated initial NIA workshops (1 June, Community Engagement) and produced report from 5 themed workshops on NIA priority areas
6 July	Meeting arranged with Wolverhampton City Council planning department

Progress: AONB



Date	Activity (exploratory meetings only)
1 June	Meeting with Cannock Chase AONB
10 July	Meeting arranged with Cotswold AONB (Wakeford)
16 July	Meeting with High Weald AONB
25 July	Meeting with Staffordshire County Council

Emerging Issues



- Lots of existing literature out there
- Tools to **identify** and **access** existing research tools! (NIA)
- Communication and engagement tools (All)
- Tools to manage tension between intense visitor pressure, high conservation value and development pressure (AONB)
- Tools to enable appreciation and value of 'hidden' green and blue assets (Black Country)
- Tools to enable more joined-up decision making across sectors (Black Country)
- Tools to '**do**' real things on the ground (All)

Key Messages

Start of a journey

Requiring institutional and behavioural change Снамбе

Challenge disintegrated decision making means going outside comfort zones

Use EXISTING tools to embed new thinking is key – not reinvent wheel